# Coming home: modelling the mating roost of the endangered bat Leptonycteris nivalis

LEONORA TORRES KNOOP<sup>1\*</sup>, ENRIQUE MARTÍNEZ-MEYER<sup>2</sup>, AND RODRIGO A. MEDELLÍN<sup>1</sup>

<sup>1</sup>Instituto de Ecología, Universidad Nacional Autónoma de México. Circuito exterior s/n, CP. 04510. Ciudad Universitaria. Ciudad de México, México. Email: <u>ltorresknoop@gmail.com</u> (LTK); <u>medellin@iecologia.unam.mx</u> (RAM).

\* Corresponding author: <u>https://orcid.org/0000-0002-1868-8013</u>.

The Mexican Long-nosed bat (Leptonycteris nivalis) is the largest nectarivorous species in the New World, and one of three migratory nectarivores in Mexico. It is considered an 'Endangered Species' under the U.S. Endangered Species Act and 'Threatened' by the Mexican Federal List of Endangered Species. In 1994, a Recovery Plan was developed by the USFWS with the participation of Mexican and American researchers, and the most urgent actions to ensure the species protection were identified. Locating and protecting roosts are among the most urgent tasks recognized. With this study, we aimed to identify the most suitable areas potentially holding additional mating roosts of Leptonycteris nivalis, and we conducted surveys of these areas to confirm its presence, and to assess the reproductive state of individuals. We used Maxent, the Genetic Algorithm for Rule-set Production (GARP), and Bioclim algorithms to generate an agreement map of the potential distribution of additional mating roosts, and we implemented a Euclidian multidimensional distances analysis to identify ecologically similar regions to "La Cueva del Diablo", the only mating roost known for the species. We identified suitable areas in the states of Morelos, Puebla and the State of Mexico. We visited seventeen caves distributed in ten different localities in these areas. For two consecutive years, we found the species in a cave called: "La Cueva de los Coyotes", located in the State of Mexico, where we captured eighteen individuals, including a pregnant female. The location of an unknown roost so far, occupied by individuals of L. nivalis, and among them a pregnant female, allows us to reflect about the reproductive dynamics of the species. In that sense, reproductive populations may be splitting into smaller colonies to mate, other than "La Cueva del Diablo", or pregnant females might me moving to additional and nearby roosts to spend the rest of the winter season. Using these tools and further refinements we may be able to locate additional mating roosts, thus, providing more possibilities for the application of conservation measures for the protection of the species.

El murciélago magueyero mayor (Leptonycteris nivalis) es el murciélago nectarívoro más grande de América y una de las tres especies nectarívoras migratorias de México. Se encuentra catalogada como especie 'En Peligro de Extinción' en Estados Unidos y como 'Amenazada' bajo la ley federal mexicana. A pesar de que L. nivalis tiene una amplia distribución en el país, solamente se ha documentado un refugio de apareamiento de esta especie: "La Cueva del Diablo", localizada en el estado de Morelos, en el centro de México. En 1994, con la participación de investigadores origen mexicano y de Estado Unidos, a través de la USFWS, se elaboró el Plan de Recuperación de L. nivalis, donde se identificaron las acciones más urgentes y necesarias para su recuperación. Dentro de dichas acciones se encuentran la localización y protección de refugios. En este estudio identificamos áreas potenciales de distribución de refugios de apareamiento en el centro de México, realizamos visitas a las zonas predichas por los análisis para confirmar la presencia de L. nivalis y realizamos una evaluación del estado reproductivo de los individuos. Para los análisis realizamos modelos de nicho ecológico utilizando los algoritmos Maxent, Bioclim y GARP y generamos un mapa consenso de las zonas potenciales de distribución. Adicionalmente, realizamos un análisis de distancias euclidanas multidimensionales para identificar las zonas ecológicamente más similares a la "Cueva del Diablo". Como resultado identificamos áreas potenciales en los estados de Morelos, Puebla y el Estado de México. Visitamos 17 cuevas distribuidas en 10 localidades y encontramos individuos de L. nivalis por dos años consecutivos en la "Cueva de los Coyotes", localizada en el suroeste del Estado de México. Capturamos 18 individuos en total, incluyendo una hembra preñada. La ubicación de un refugio ocupado por la especie L. nivalis, y particularmente por una hembra preñada, nos permite reflexionar sobre las dinámicas reproductivas de la especie. En ese sentido, las poblaciones reproductivas podrían estarse separando en pequeñas colonias de apareamiento, a parte de "La Cueva del Diablo", o las hembras preñadas podrían estarse moviendo hacia otros refugios para pasar el resto del inverno. Con el mejoramiento de las técnicas utilizadas en este estudio será posible encontrar y proteger refugios de apareamiento adicionales de L. nivalis.

*Keywords:* Cueva del Diablo; ecological multidimensional distances analysis; ecological niche modeling; mating roost; Mexican Long-nosed bat; potential distribution.

© 2023 Asociación Mexicana de Mastozoología, www.mastozoologiamexicana.org

#### Introduction

The Mexican Long-nosed bat (*Leptonycteris nivalis*) is one of the three nectarivorous migratory species in Mexico and the largest bat within the guild in the American continent. It is considered a relatively rare and scarce species (Arita and Humphrey 1988), and presents a complex biology, therefore, it is a species difficult to study. Despite the lack of information regarding some basic ecological and biological characteristics of the species, there is relevant information that has been generated in the last decades about foraging behavior, migratory movements, diet, habitat use, and genetics (Hayward and Cockrum 1971; Easterla 1972; Moreno-Valdéz

<sup>&</sup>lt;sup>2</sup>Instituto de Biología, Universidad Nacional Autónoma de México. Circuito exterior s/n, CP. 04510. Ciudad Universitaria. Ciudad de México, México. Email: <u>emm@ib.unam.mx</u> (EM-M).

et al. 2000; Téllez 2001; Sánchez and Medellín 2007; Ammerman et al. 2009; Toledo 2009; Galicia 2013). For instance, a general migration pattern has been proposed by several authors (Baker and Cockrum 1966; Barbour and Davis 1969; Hayward and Cockrum 1971; Easterla 1972; Humphrey and Bonnacorso 1979; Wilson 1985; Arita 1991; Schmidly 1991; Hoyt et al. 1994; Rojas-Martínez et al. 1999; Moreno-Valdéz et al. 2000; Rojas-Martínez 2001; Téllez 2001; Moreno-Valdez et al. 2004; Ammerman et al. 2009; Medellín et al. 2009). While females spend summers in the northern part of the range, in the Chihuahuan Desert, in Mexico, where they give birth and establish maternity roosts (Easterla 1972; Arita and Humphrey 1988; Moreno-Valdez et al. 2004; Ammerman et al. 2009), males supposedly move along an altitudinal gradient throughout the year in the center of Mexico (Rojas-Martínez et al. 1999). Eventually, females and young seem to move towards southwestern United States, to the Big Bend National Park, in Texas (Easterla 1972; Schmidly 1991; Ammerman et al. 2009; Adams and Ammerman 2015) and to the Romney Cave, in the Big Hatchet Mountains, in New Mexico (Hoyt et al. 1994). By the late summer and early autumn, females and sub-adults migrate to the southern part of their distribution, in Central Mexico, where they meet with the males (Arita and Humphrey 1988; Hoyt et al. 1994). It is in this stage of the cycle when mating occurs (Téllez 2001; Toledo 2009). By the end of winter and early spring, only the pregnant females return to the north of México (Moreno-Valdez et al. 2004).

Mating behavior of *L. nivalis* has been reported only in one roost called "La Cueva del Diablo" (<u>Téllez 2001</u>; <u>Toledo</u> <u>2009</u>; hereafter CDMR for Cueva del Diablo Mating Roost). The CDMR is located in a highly threatened region in the state of Morelos, in Central México. This cave maintains a big population of the species throughout the winter season every year, providing a promising start for the reproduction cycle of the colony.

The region in which CDMR is located is under severe anthropogenic pressure from accelerated urban development. Additionally, the cave is accessible and regular human activity represents a significant detriment on the bat population. Although CDMR consists of one of the most important roosts for the species and have historically maintained a relatively big population, in the last decade, population size has been consistently low with some oscillations. For instance, in 1996 population size was estimated around 5,000 individuals; in 2008 between 8,000 and 10,000 individuals (Medellín 2003; López-Segurajáuregui *et al.* 2006); in December 2012, approximately 4,000 individuals were present (personal observation, December 2012), and from 2011 to 2016 this colony size has remained this size and stable (USFWS 2018).

Leptonycteris nivalis is considered 'Endangered' by both the IUCN (Medellín 2016) and the United States Endangered Species Act (USFWS 1994) and as 'Threatened' by the México (SEMARNAT 2010). Among the underlying factors for the risk categorization are: the lack of information

64 THERYA Vol. 14 (1): 63-74

regarding the species' population status in its entire distributional range; the general small size of colonies (Arita and Humphrey 1988); the low number of known roosts (USFWS 1994; Téllez 2001); the high dependence on food availability across seasons and range (Easterla and Whitaker 1972; Humphrey and Bonnacorso 1979; Moreno-Valdéz et al. 2000); and the high risk observed in the CDMR (Medellín 2003; López-Segurajáuregui *et al.* 2006; Galicia 2013).

In order to identify the main threats for the conservation of *L. nivalis,* to detect the most urgent information to obtain, and the main recovery actions to take, in 1994, a Recovery Plan for the species was developed as part of the Endangered Species Act process (USFWS 1994). Later, in 2015, specialists met to review and update the species status assessment (USFWS 2018). In both evaluations, the location and protection of new roosts was recognized as an urgent need.

In this study, we aimed to identify additional potential mating roosts of *L. nivalis* by using Ecological Niche Modeling (ENM) and Euclidian Multidimensional Distances Analysis (EMDA) to assess habitat suitability, by finding ecologically similar areas to the site where the CDMR is located. For doing this, we incorporated environmental variables that could be influencing their presence and, we conducted field surveys to the predicted areas to confirm the presence of the species. The use of these techniques represents the first effort to locate specific bats 'roosts, and particularly for *L. nivalis*.

#### **Materials and methods**

Study site. With the aim at focus our study to the region where the species has been recorded during winter, our study was held including the entire central region of México and considering the distribution of the main ecosystems used by the species. In terms of biogeographical criteria, this region encompasses the Trans-Mexican Volcanic Belt province and part of the Balsas Basin province. We used the entire area, composed by both physiographic provinces, for the calculation of the environmental Euclidian distances between the CDMR location and the rest of the study area and for the development of Ecological Niche Models. The Trans-Mexican Volcanic Belt is a physiographic province spanning more than 880 km east to west and is characterized by the presence of mountains with peaks above 5,000 meters (Morrone 2001), from which one is the type locality of the species (Saussure 1860). The climate is largely temperate with most of the rainfall occurring in summer C(w) (Köppen classification and modified by García 1998). The vegetation type includes tropical dry forest, pine-oak forest, shrublands, and in a lesser extent, cloud forest and alpine vegetation (Rzedowski 1978; Instituto Nacional de Estadística y Geografía; INEGI 2016). The Balsas Basin province is bound on the north by the Trans-Mexican Volcanic Belt and to the south by the Sierra Madre del Sur province. It is composed mainly of pine-oak forests and tropical dry forests. The predominant climate is tropical with dry winters (Aw; Rzedowski 1978).

The CDMR is located in the Santo Domingo locality, approximately 4 km north of the town of Tepoztlán, in the state of Morelos, at 1960 masl. (Hoffman *et al.* 1986; López-Segurajáuregui *et al.* 2006). It is in the buffer zone of the "Corredor Biológico del Chichinautzin", a federally protected area under the category of Protection of Flora and Fauna, decreed by the National Commission of Protected Areas (Comisión Nacional de Áreas Naturales Protegidas; CONANP 2016) and is part of the Trans-Mexican Volcanic Belt province (Figure 1).

*Euclidian multidimensional distances analysis (EMDA).* Euclidian Multidimensional Distance Analysis are developed by using Geographic Information Systems (GIS) to identify cells or pixels with the least ecological Euclidian distance within a map of an established area according to some ecological variables. For this analysis, we defined ecological Euclidian distance through ecological and environmental variables that we assume are characterizing the site where the CDMR is, and we aim at finding the most ecologically similar areas. For doing that we followed <u>Rice *et al.*</u> (2003) and <u>Ferreira de Siqueira *et al.* (2009)</u> methods, which calculated Euclidian distances in an environmental space between two geographical points. By using ArcGis (ESRI 2011), we set CDMR as a reference point in an environmental space to calculate the multidimensional Euclidean distance between all pixels of the area and the CDMR. For this analysis, we used 19 environmental variables from Worldclim (Hijmans 2005) and three topographical variables: elevation, topographic index, and aspect (U. S. Geological Survey 2001). All variables were z-standardized and combined in ArcGis. Finally, we classified the resulting ecological distances in five unitless categories (0 to 2,500, 2,500 to 5,000, 5,000 to 10,000, and 10,000 to 20,000). Lower values represent greater ecological similarity to CDMR.

*Ecological niche modeling (ENM).* Ecological Niche Modeling identifies non-random associations between environmental conditions and known species presence (Nix 1986; Guisan and Zimmerman 2000; Soberón and Peterson 2004; Peterson *et al.* 2011) to identify potential distribution of the species across a delimited area. To generate the models, biological data from species records and data on environmental variables that characterize the ecological niche are required as inputs.

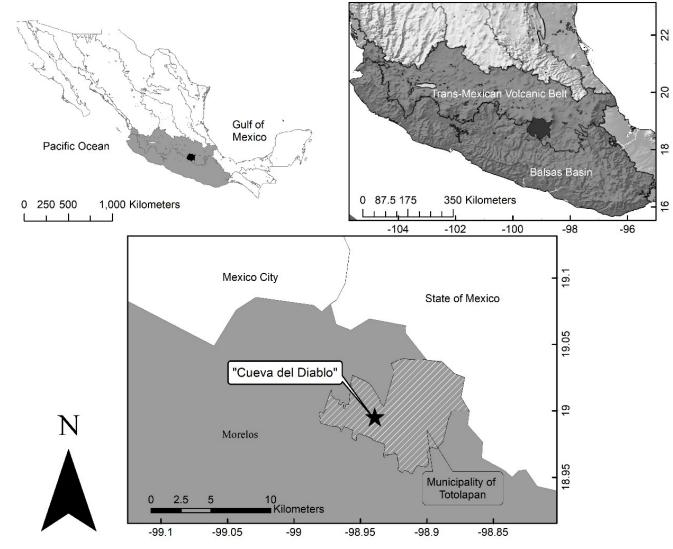


Figure 1. Study site. Top: Location of the Balsas Basin and the Transvolcanic Belt provinces. Bottom: Location of the cave "La Cueva del Diablo".

*Biological data.* We modeled the potential distribution of the Mexican Long-nosed bat during the autumn and winter seasons in the center of México. We gathered information on the presence records of this species from published literature and scientific collections to obtain different and independent locations for the ENM (Supplementary material 1). When possible, we visited the museum collections to assess the taxonomic identification of every specimen. We examined both skulls and specimens.

We used only museum records of the species corresponding in space and time with the mating season of the species (*i. e.* locations in central México and from late autumn to early spring). To avoid bias in our analyses we only use one record per locality. We generated three stacks of biological data of different length: 1) from August to March, hereafter "8 - M" for the eight months comprised, 2) from September to February, hereafter "6 - M" for the six months comprised, and 3) from November to February, hereafter "4 - M" for the period of four months.

Environmental data. For the ENM we used three monthly environmental surfaces: highest temperature, lowest temperature, and monthly total precipitation (Cuervo-Robayo et al. 2013), and the three aforementioned topographical variables. We used the Cuervo-Robayo and collaborators surfaces because they consist in the most up to date highresolution climate surfaces for México, and they cover a wider and recent period. We consider these variables as appropriate for this analysis not only because of the higher quality of the data, compared to the other three available climate surfaces for the country (Sáenz-Romero et al. 2009; Téllez-Valdés et al. 2011; Hijmans et al. 2005), but also because they represent the base for other derived climate variables that consider annual patterns, and for this study we aimed at model only the winter ecological niche of L. nivalis. We generated three environmental data stacks corresponding temporally with the biological data stacks (i. e. "8-M", "6 - M" and "4 - M").

Ecological niche models- We generated ecological niche models for the three-time stacks with Maxent 3.3.3k (Phillips et al. 2006; Phillips and Dudik 2008), GARP (Stockwell and Noble 1992), and Bioclim (Nix 1986). For GARP and Bioclim we used the OpenModeller platform using the GARP with best subsets mode (Anderson et al. 2003; Muñoz et al. 2009). We built models corresponding to each period using the three algorithms. As a result, we obtained a total of nine models. We created a binary map for each model by defining a threshold value based on the prediction characteristics of the algorithms (Table 1). For Bioclim a threshold was established considering omission error of 0, for Maxent less than 10 %, and for GARP less than 20 %. For each period, the three binary maps corresponding to each algorithm were overlapped, and those areas that were predicted by the three algorithms were -again- converted to a binary map, generating a period consensus map. For doing this, we established an identifier value for each period model (4, 60, 800 for the 4 – M, 6 – M, 8 – M, respectively). Finally, we

Table 1. Criteria used for each model to establish threshold values.

Period	Algorithm	Threshold criteria
August – March	Maxent	Logistic threshold value: 0 - 0.199 (absence) and > 0.199 (presence)
	GARP	Consensus of eight models
	Bioclim	Area containing 100 % of the records
September –February	Maxent	Logistic threshold value= 0 - 0.249 (absence) > 0.249 (presence)
	GARP	Consensus of seven models
	Bioclim	Area containing 100 % of the records
November – February	Maxent	Logistic threshold value= 0 - 0.404 (absence) > 0.404 (presence)
	GARP	Consensus of nine models
	Bioclim	Area containing 100 % of the records

constructed a final agreement map by overlapping the predicted area of the three resulting period consensus maps using the merge function of the ArcGis (Figure 2).

Most of the museum records that were used for our analyses came from very few unique locations (34); therefore, all models used all data as training data. Additionally, to evaluate the predictive capacity of each model, we generated models using 75 % of records as training data and 25 % as testing data. Furthermore, using the omission error values of the testing data we assessed all model predictions using the area under the ROC curve and a Chi-Square Goodness of Fit test (Supplementary material 2).

Euclidian Multidimensional Distances Analysis and Ecological Niche Modeling. The ENM final map was overlapped with the map obtained from the EMDA. Finally, we used a land cover and vegetation map (Series IV) generated by the National Institute of Geography and Statistics (INEGI 2016) to selected areas with low natural vegetation impact.

Fieldwork. During the winters of 2012 and 2013 we conducted visits to several caves (both in private and protected lands) within the high-suitability areas identified in our analyses. During the day, we entered the caves to look for evidence of the presence of L. nivalis (the species' characteristic smell and traces of guano of a nectarivorous bat). During nights, we set mist nets at cave entrances to capture and identify the species present, following the Medellín et al. (2008) identification key. For all individuals that we captured, we registered the species and took standardized measurements of body mass and forearm length. For all L. nivalis individuals we estimated age, determined the sex, and performed a first assessment of the reproductive state of the individuals. For females, we observed characteristics associated to gestation or lactation, such as the presence of enlarged nipples and milk-filled mammary glands, and the detection of palpable embryos (in small mammals' embryos tend to be palpable after one week; Kunz et al. 1996). This allowed us to distinguish between apparently inactive, lactating, and pregnant females. For males, we assessed whether the testes were scrotal or abdominal (Kunz and Parsons 1988).

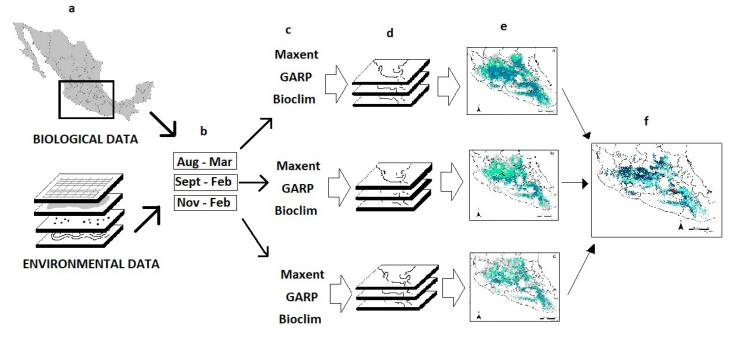


Figure 2. ENM method used in the study. Biological and environmental data (a) were divided into three periods of time (b). Maps were generated with three different algorithms (c), for each period (d). A consensus map of the three algorithms for each period was generated (e). We obtained a final agreement map of all time periods for all algorithms (f).

Additionally, to identify females in their earliest stages of gestation, as well as sexually receptive females, we performed cytological tests following Goldman et al. (2007). We collected vaginal smears to identify the structure of the vaginal epithelial cells. This involved the introduction of 2 µl of physiological solution into the vaginal orifice using a micropipette (vol.= 0.5-10  $\mu$ l) and collecting the wash fluid that carried epithelial cells. We only conducted one trial per female, even if that trial failed. Afterwards, we observed the epithelial cells using an optic microscope (40x and 100x). Furthermore, as an exclusive event, to corroborate the reproductive status of a pregnant female in its earliest stage, in addition to the cytological assessment, we collected one pregnant female of L. nivalis. We euthanized this individual by administering an intraperitoneal injection of a lethal dose of Sodium Pentobarbital with a very smallgauge needle two hours after it was collected. We followed protocol described in the Euthanasia Reference Manual (The Human Society of United States 2013). Captures and animal management were conducted following the American Society of Mammologists (ASM) guidelines (Sikes et al. 2016) and using the License of scientific collector (Research permit SGPA/DGVS/06361/16) provided by the Secretary of the Environment and Natural Resources (Secretaría de Medio Ambiente y Recursos Naturales in Spanish; SEMAR-NAT). All procedures were made ensuring all bats' welfare and the least suffering.

#### Results

*Euclidian Multidimensional Distances Analysis and Ecological Niche Modeling.* From 347 individuals that we examined, belonging to five scientific collections: Escuela Nacional de Ciencias Biológicas (ENCB), Colección Nacional de Mamíferos (CNMA), Universidad Autónoma Metropolitana (UAMI), Colección de Mamíferos del Museo de Zoología de la Facultad de Ciencias (MZFC-M), and the Colección Osteozoológica del Laboratorio de Arqueozoología M. en C Ticul Álvarez Solórzano del Instituto Nacional de Antropología e Historia (INAH), 73 % were correctly identified as *L. nivalis*; the rest corresponded to *L. yerbabuenae*. Furthermore, considering four more scientific collections: Colegio de la Frontera Sur (ECOSUR Chiapas), Centro Interdisciplinario de Investigación para el Desarrollo Integral Regional, Unidad Oaxaca and Unidad Durango (CIIDIR), and the Universidad Autónoma de Aguascalientes (UAA), we obtained 51 different localities in central México for the 8 - M period, 26 for the 6 - M period and 16 for the 4 - M period.

The EMDA showed that the region with the most similar environmental characteristics to CDMR is transversally distributed throughout the north of Morelos, across the "Tepozteco" formation, in the south of the State of México, in the northwest region of Puebla, and, scarcely, in the north of Guerrero (Figure 3).

Regarding the ENM, due to a higher number of localities used for the 8 - M period, the predicted area by this approach was considerably larger than the other models (6 - M and 4 - M). This area consisted in a broad band located mainly in the Trans-Mexican Volcanic Belt encompassing of Jalisco, Michoacán, Guanajuato, Querétaro, San Luis Potosí; as well as a more defined area located between México City and a small part of the State of México, in the Balsas Basin province. Finally, this model also predicted a considerable region located between the Balsas Basin and the Southern Sierra Madre provinces, throughout most of Morelos, south of Puebla, and northeastern and northwestern of Guerrero and Oaxaca, respectively (Supplementary material 2).

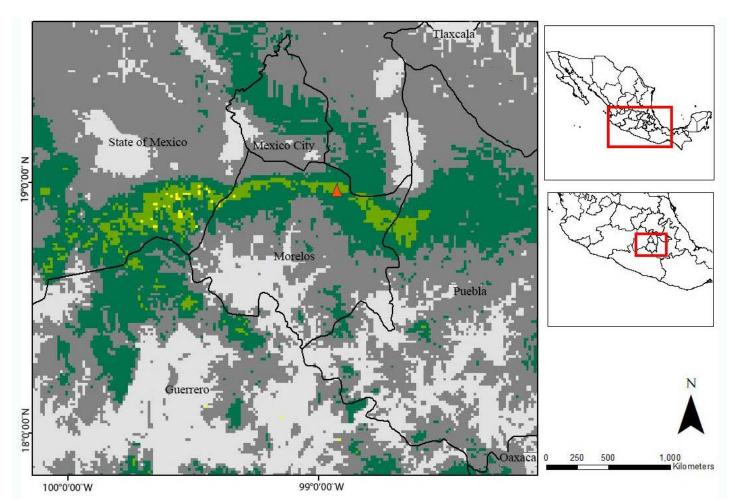


Figure 3. EMDA to "La Cueva del Diablo", Tepoztlán, Morelos, Mexico. Yellow: region with the lowest ecological distance, hence, the most ecologically similar region to CDMR (distance of 2,500). Light green: the next most environmentally similar region (2,500 - 5,000). Dark green: third distance class (5,000 - 10,000). Dark gray: regions with an ecological distance between (10,000 - 15,000). Light gray: the most ecologically different region to CDMR (> 15,000).

Furthermore, the ecological niche modeling agreement maps from the three periods that were analyzed identified a few common areas of potential distribution, which -although not entirely- corresponded to the regions predicted by the more restricted model (corresponding to the 4-M period). These areas encompass a relatively narrow strip that cross from the southeast of the state of Jalisco, through the north of Michoacan, south of the State of México, north of Morelos, western and south of Puebla, down to the north of Oaxaca, and a small area in the northeast of Guerrero. Additionally, a reduced area located in the north of Guanajuato and Querétaro, and the south of San Luis Potosí was predicted by the three models too (Figure 4).

In addition to differences and similarities found in the areas predicted by the three time periods, variations in performance values, according to the algorithm were also observed. For instance, Bioclim showed 0 omission error, and the highest  $X^2$  values, but it also predicted the wider potential areas. In that sense, a trade-off between omission error and percentage of area predicted by the algorithms was observed. In general terms, GARP predicted a more constrained area (allowing a more precise field search), but it also showed de highest omission error. This

was expected because we established a higher threshold for this algorithm because GARP tends to overpredict. Specifically, for the 4 – M model, Maxent showed the best performance, showing the lowest omission error (12.5 %), and the more constrained area (17.6 %). All the results of the chi-square tests that were performed were significant (P <0.005; Supplementary material 3).

Finally, the map resulting from the overlapping of the EMDA analysis and the final agreement map of the ENM show that a narrow, but well defined, strip crossing transversely the south oh the State of México, north of Morelos and southwestern Puebla, holds the most suitable habitat for the location of additional mating roosts for *L. nivalis* (Figure 5A). Nevertheless, this particular region is under severe anthropogenic pressure, therefore, a great proportion of the predicted region is highly disturbed. In that sense, according to the land cover information, the most conserved area of potential suitable habitat consists of a narrower corridor located in the boundary between the south of the state of México, and the northeast of Morelos (Figure 5B).

*Field results.* In fourteen nights of sampling effort, we visited a total of seventeen caves in eight unique sites in central México (Supplementary material 4). We found *L*.

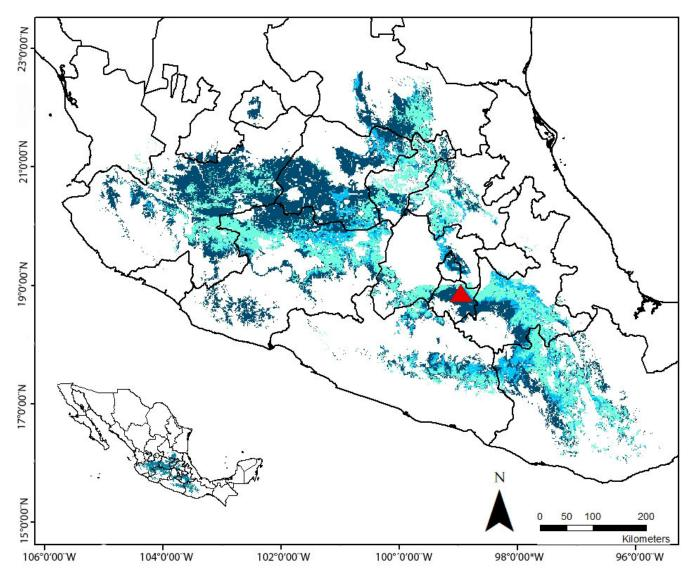


Figure 4. Agreement map of potential distribution of *L. nivalis* generated by three periods of training data (8 - M, 6 - M and 4 - M). Dark blue: Region predicted by the model 8 - M. Light blue: Region predicted by the model 6 - M. Aqua green: Region predicted by the model 4 - M. Red triangle: Location of "La Cueva del Diablo".

*nivalis* individuals in only one cave: "La Cueva de los Coyotes," located in the Municipality of Tonatico, south of the State of México, near the boundary with Guerrero.

In four visits conducted to "La Cueva de los Coyotes", we captured a total of 18 individuals of the Mexican Longnosed bat. Due to our "one trial" procedure for cytological tests we obtained epithelial cells from only one female in January 2014. We found nucleated cells as the predominant cell type and a small number of leukocytes in the smear (Supplementary material 5). This result indicates that the female was probably in a transition process between diestrous and a proestrous stages. In addition, on January 28<sup>th</sup> of 2013, we collected a female for the corroboration of the reproductive status, and she was carrying a 15 mm embryo.

#### Discussion

Our results show that the most suitable area for the location of additional mating roosts of *L. nivalis* is located in a narrow strip running from southwestern State of México

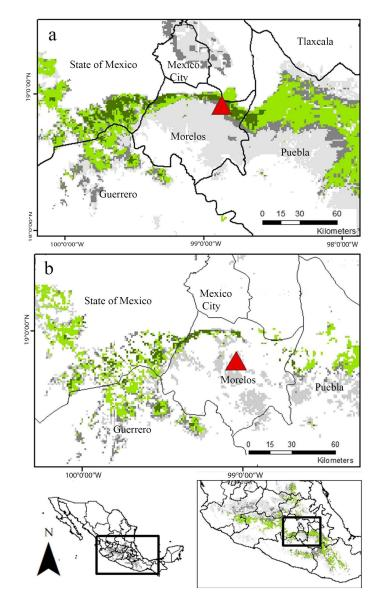
to northern Morelos and southwestern Puebla, in Central México. Within this area, we identified a cave called "La Cueva de los Coyotes", in which for two consecutive years we found 18 individuals of L. nivalis and at least one pregnant female. Usually, colonies of *L. nivalis* are composed by thousands of individuals (López et al. 2006; Sánchez and Medellín 2007; Toledo 2009), therefore, finding this small number of individuals makes and interpretation of the type and use of this roost difficult. However, the presence of the species for two years may indicate that the area, and specifically, the roost, is being used somehow. It is possible that roosts located among ecological similar areas to CDMR are being used sparsely for parturition and births, and not specifically for the mating. It is also plausible to think that additional mating roosts are distributed along ecologically similar areas, but they are not used by colonies as large as that of the CDMR. Previous studies have suggested that northern colonies of L. nivalis are more numerous than the southern ones (Easterla 1972; Easterla and Whitaker 1972). Additionally, the spreading into smaller colonies following

a decreasing latitudinal gradient pattern has already been documented in the Brazilian Free-Tailed bat (*Tadarida brasiliensis*) maternity colonies (<u>López-González and Best 2006</u>).

Furthermore, the finding of individuals of L. nivalis may indicate that their presence is not a fortuitous event, and questions may arise regarding the reproductive dynamics of the species. For instance, is the presence of a pregnant and a sexually receptive female enough evidence to consider "La Cueva de los Coyotes" a mating roost? or, is "La Cueva de los Coyotes" a transitional roost to reach other, -more suitable- caves? Is the occupation of this type of roost a consistent and normal process, or does it constitute a consequence of the perturbation of "La Cueva del Diablo", and therefore, a reflection of the observed decline in size population in this cave? Despite all possible scenarios, all previous information collected for L. nivalis indicates that CDMR represents the most important roost in the southern part of the species distribution range due to the large population it holds yearly during winter, and the consistent mating behavior that has only been documented there (López-Segurajáuregi et al. 2006).

Our ENM showed that, besides the region described above, an additional area was identified as a potentially suitable area for the location of roosts of the species. It is possible that this outcome is the result of a more complex association of L. nivalis with the environmental variables used for the models than the one that was assumed for this study. For instance, records of L. nivalis that were used for the construction of the ENM could be reflecting a relative ecological plasticity in the species since the models identified potential regions that are not ecologically similar to the CDMR (at least not through the environmental variables used in this study). This region includes the Mixteca region, located in northern Oaxaca and southern Puebla. The capacity of the species to use a variety of habitats, such as tropical dry forest, pine-oak forest, and shrublands (Arita 1991), could be the result of a relative broad tolerance spectrum of L. nivalis to different environmental factors. Additionally, a foraging compensatory capacity has been documented for this species (Avala-Berdon et al. 2013; Galicia 2013). By incorporating this information into further analyses, it could be possible to obtain more accurate estimates of potential areas of distribution of L. nivalis as well as the identification of potential mating and maternity roosts.

Limitations of the methods followed in this study include that ecological niche models are very sensitive to the quality and quantity of records. Therefore, the lack of information of the species, along with its complex biology and its ability to take long flights could limit model performance (it has already been documented that the smaller sister species *L. yerbabuenae* can make flights of more than 100 km per night; <u>Medellín *et al.* 2018</u>). Furthermore, since *L. nivalis* is a species that shows a strong cave roosting affinity, it could be also informative to know microclimate requirements of their roosts, in addition to habitat requirements through a landscape perspective. Therefore, future studies



**Figure 5.** Overlap of EMDA and ENM maps. a. Potential distribution area. b. Conserved patches of the potential distribution area. Dark green: ecologically more similar region to "La Cueva del Diablo" and area predicted in the three periods for ENM analyses. Light green represents regions that were predicted by three of the four analyses we carried out. Dark gray: represents regions that were predicted only by two of the resulting maps. Light gray: areas predicted by only one analysis. Red triangle: Location of "La Cueva del Diablo".

could consider not only macroscale habitat characteristics, but also some of the geological and topographical features that may influence roost selection.

Moreover, our study identified regions that met environmental conditions associated with mating roosts during winter season. These predictions could be complemented with a landscape characterization of the area of distribution of *L. nivalis* through the identification of potential foraging patches and assessing their use by the species. In addition, foraging areas can be associated with known roosts, and consequently, information regarding daily movements, energy and environmental requirements can be estimated, providing powerful tools for the conservation of the species.

Although additional refinements of our analyses are required, and the identification of relevant climatic vari-

ables defining ecological niche of L. nivalis were not within our goals, we consider that precipitation and temperature acted as appropriate variables to evaluate the habitat suitability for the species because we located a delimited geographical area that corresponded to the distribution of the main ecosystems used by the species (*i. e.* tropical dry forest, pine-oak forest, and the transition zones between them; Arita 1991). Moreover, nectar-feeding bats depend on the availability of blooming flowers and nectar production; thus, they depend on the phenological patterns of the plant species that conform their diet. In that sense, precipitation and temperature patterns are intimately related to food availability, as they consist in the main environmental triggers for regulating phenological processes (Lyndon 1992; Marqués et al. 2004; Diaz and Granadillo 2005; Stevenson et al. 2008). Hence, these variables should be influencing the foraging ecology of *L. nivalis* too. Despite there is much to be learned regarding flight ecology, flight daily distances, and foraging ecology for this species, feeding resource distribution and availability appears to influence their distribution and migratory movements (Fleming et al. 1993). Furthermore, physiological characteristics of the species could also be influencing the distributional patterns observed for the species by giving the species the faculty of inhabiting colder environments relative to other close related species (Avala-Berdon et al. 2013). For instance, Espinosa (2008), found that minimum temperature is the variable that remains constant across all localities of L. nivalis throughout the entire year. In contrast, precipitation varies considerably between winter and summer localities.

The conservation of the endangered migratory species *L. nivalis* depends on the protection of multiple key elements throughout its entire range of distribution (USFWS 1994). Within these elements, the temporal mating roosts used by the colonies each year are essential to the long-term conservation of the species. The "Cueva del Diablo" mating roost (CDMR), located in central México, is the only mating roost known for this species and is under threat from disruptive activities in and around the cave; therefore, it is of capital importance to locate additional mating roosts, and to increase our understanding of the population dynamics of this species.

This study represents the first effort to find such a specific target as mating roosts for a bat species. The main potential regions predicted by our analyses covered the "Chichinautzin" corridor (located in the north of Morelos), southwestern Puebla and southeastern State of México. We recommend further exploration of this area to identify more mating roosts of *Leptonycteris nivalis*. Additionally, future monitoring of "La Cueva de los Coyotes" is important to elucidate its role in the reproductive dynamic and the conservation of this species.

#### Acknowledgments

We dedicate this work to Dr. Alfred Gardner, a pioneer, leader, and steadfast friend whose legacy reaches out to

many mammalogists all over the world. Gracias Alfredo!! Thanks to Bat Conservation International (BCI) and Bioconciencia A.C. for the funding for conducting this project. We thank C. Moreno for technical support. Thanks to the Botanical Garden of the Universidad Nacional Autónoma de México, and to the support and assistance of the authorities of the municipality of Tonatico, State of Mexico. To the Scientific collections and their curators and staff: Colección Zoológica de la Universidad Autónoma de Aguascalientes (UAA), curated by G. de la Riva Hernández; Colección de Vertebrados de la Facultad de Ciencias de la Universidad Autónoma de Baja California (CVUABC), curated by A. A. Guevara; Colección de Mamíferos del Centro de Investigaciones Biológicas del Noroeste" (CIBNOR), curated by S. T. Álvarez Castañeda; Colección Mastozoológica de la Universidad Autónoma de Campeche (UAC), curated by O. G. Retana Guiascón; Colección Mastozoológica del Colegio de la Frontera Sur (ECOSUR) Unidad San Cristóbal de las Casas, Chiapas, curated by C. Lorenzo Monterrubio; Colección Zoológica Regional (Mammalia) del Instituto de Ecología e Historia Natural de Chiapas (CZRMA), curated by A. Riechers Pérez; Colección de Mastozoología de la Escuela Nacional de Ciencias Biológicas (ENCB), curated by J. C. López Vidal; Colección Nacional de Mamíferos del Instituto de Biología de la Universidad Nacional Autónoma de México (CNMA), curated by F. A. Cervantes Reza; Colección de Mamíferos de la Universidad Autónoma Metropolitana (UAMI), curated by N. González; Colección de Mamíferos del Museo de Zoología de la Facultad de Ciencias (MZFC-M), curated by L. S. León Paniagua; Colección Osteozoológica del Laboratorio de Argueozoología M. en C Ticul Álvarez Solórzano del Instituto Nacional de Antropología e Historia., curated by A. F. Guzmán Camacho; Colección de Mamíferos del Centro Interdisciplinario de Investigación para el Desarrollo Integral Regional (CII-DIR Durango), curated by C. López González; Colección de Mamíferos del Instituto Tecnológico de Huejutla, Hidalgo (HMAM), curated by S. de M. A. Mejenes López; Colección de Vertebrados del Instituto Manantlán de Ecología y Conservación de la Biodiversidad (IMECBIO), curated by L. I. Íñiguez Dávalos; Centro de Educación Ambiental e Investigación Sierra de Huautla (CEAMISH) de la Universidad Autónoma de Morelos, curated by F. X. González Cózatl; Colección de Mamíferos de la Facultad de Ciencias Biológicas de la Universidad Autónoma de Nuevo León (UANL), curated by J. A. Niño, Colección Mastozoológica del Centro Interdisciplinario de Investigación para el Desarrollo Integral Regional, Unidad Oaxaca (CIIDIR Oaxaca), curated by M.A. Briones Salas; Colección de Mamíferos del Instituto de Ecología y Alimentos (IEA) de la Universidad Autónoma de Tamaulipas (UAT), curated by H. A. Garza Torres; Colección de Mamíferos del Instituto de Investigaciones Biológicas, Universidad Veracruzana, curated by A. González Christen; and Colección Mastozoológica del Museo de Zoología, Universidad Autónoma de Yucatán, curated by S. F. Hernández Betancourt.

### Literature cited

- ADAMS, E. R., AND L. K. AMMERMAN. 2015. A serpentine antenna configuration for passive integrated transponder tag readers used at bat roosts. The Southwestern Naturalist 60:393–397.
- ANDERSON, R. P., D. LEW, AND A. T. PETERSON. 2003. Evaluating predictive models of species' distributions: Criteria for selecting optimal models. Ecological Modelling 162:211–232.
- Ammerman, L., *et al.* 2009. Census of the endangered Mexican long-nosed bat *Leptonycteris nivalis* in Texas, USA, using thermal Imaging. Endangered Species Research 8:87–92.
- ARITA, H. T. 1991. Spatial Segregation in long-nosed Bats, Leptonycteris nivalis and Leptonycteris curasoae, in Mexico. Journal Mammalogy 72:706–714.
- ARITA, H. T., AND S. R. HUMPHREY. 1988. Revisión taxonómica de los murciélagos del género *Leptonycteris*. Acta Zoológica Mexicana 29:1–60.
- AYALA-BERDON, J., ET AL. 2013. Digestive capacities allow the Mexican long-nosed bat (*Leptonycteris nivalis*) to live in cold environments. Comparative Biochemistry and Physiology. Part A 164:622–628.
- BAKER, R. J., AND E. L. COCKRUM. 1966. Geographic and ecological range of the long-nosed bats, *Leptonycteris*. Journal of Mammalogy 47:329–331.
- BARBOUR, R. W., AND W. H. DAVIS. 1969. Bats of America. University Press of Kentucky, Lexington, U.S.A.
- Comisión Nacional de Áreas Naturales Protegidas (CONANP). 2016. Corredor Biológico Chichinautzin. <u>https://www.gob.mx/</u> <u>semarnat/articulos/corredor-biologico-chichinautzin</u>. Accessed on December, 2016.
- CUERVO-ROBAYO, A. P., ET AL. 2013. An update of high-resolution monthly climate surfaces for Mexico. International Journal of Climatology 34:2427–2437.
- DIAZ, M., AND E. GRANADILLO. 2005. The significance of episodic rains for reproductive phenology and productivity of trees in semiarid regions of northwestern Venezuela. Trees 19:336–348.
- EASTERLA, D. A., AND J. O. WHITAKER. 1972. Food habits of some bats from Big Bend National Park, Texas. Journal of Mammalogy 53:887–890.
- EASTERLA, D. A. 1972. Status of *Leptonycteris nivalis* (Phillostomidae) in Big Bend National Park, Texas. The Southwestern Naturalist 17:287–292.
- ESPINOSA, L. A. 2008. Análisis de los nichos ecológicos estacionales de murciélagos migratorios. M. Sc. thesis. Universidad Nacional Autónoma de México, Ciudad de México, México.
- ESRI. 2011. ArcGis GIS. v9.2. Environmental Systems Research Institute, Inc., Redlands, U.S.A.
- FERRERIRA DE SIQUEIRA, M., ET AL. 2009. Something from nothing: Using landscape similarity and ecological niche modeling to find rare plant species. Journal for Nature Conservation 17:25–32.
- FLEMING, T. H., R. A. NÚÑEZ, AND L. S. L. STERNBERG. 1993. Seasonal changes in the diets of migrant and non-migrant nectarivorous bats as revealed by carbon stable isotope analysis. Oecologia 94:72–75.
- GALICIA, R. 2013. *Ipomoea murucoides* (Convolvulaceae) como recurso de invierno para *Leptonycteris nivalis* (Phyllostomidae) en Tepoztlán, Morelos, México. Bachelor´s thesis. Universidad Nacional Autónoma de México, Ciudad de México, México.

- GARCÍA, E. 1998. Climas (clasificación de Köppen modificado por García). Comisión Nacional para el Conocimiento y Uso de la Biodiversidad. Scale 1:1,000,000. México.
- GOLDMAN, J. M., A. S. MURR, AND R. L. COOPER. 2007. The rodent estrous cycle: Characterization of vaginal cytology and its utility in toxicological studies. Birth Defects Research (Part B) 97:84–97.

GUISAN, A., AND N. E. ZIMMERMANN. 2000. Predictive habitat distribution models in ecology. Ecological Modelling 135:147–186.

- HAYWARD, B. J., AND E. L. COCKRUM. 1971. The natural history of the western long-nosed bat *Leptonycteris sanborni*. Western New Mexico. University Research in Science 1:75–123.
- HIJMNAS, R. J., *et al.* 2005. Very high resolution interpolated climate surfaces for global land areas. International Journal of Climatology 25:1965–1978.
- HOFFMAN, A., J. G. PALACIOS-VARGAS, AND J. B. MORALES-MALACARA. 1986. Manual de Bioespeleología, (con nuevas aportaciones para Morelos y Guerrero, México). Universidad Nacional Autónoma de México, Ciudad de México, México.
- HOYT, R. A., J. S. ALTENBACH, AND D. J. HAFNER. 1994. Observations on long-nosed bats (*Leptonycteris*) in New Mexico. The Southwestern Naturalist 39:175–179.
- HUMPHREY, S. R., AND F. BONACCORSO. 1979. Population and community ecology. Pp. 409–441, *in* Biology of Bats of the New World. Family Phyllostomidae. Part 3 (Baker, R. J., J. K. Jones Jr., and D. Carter, eds.). Museum of Texas Tech University. Lubbock, U.S.A.
- INSTITUTO NACIONAL DE ESTADÍSTICA Y GEOGRAFÍA (INEGI). 2016. Conjunto Nacional de Información de Uso de Suelo y Vegetación. Serie IV. Scale 1:250,000, Aguascalientes, México.
- KUNZ, T. H., AND S. PARSONS (EDS.). 1988. Ecological and Behavioral Methods for the Study of Bats. Smithsonian Institution Press. Washington, U.S.A.
- KUNZ, T. H., C. WEMMER, AND V. HAYSSEN. 1996. Sex, age and reproductive condition. Measuring and monitoring biological diversity. Pp. 279–290, *in* Standard Methods for Mammals (Wilson, D. E., F. R Cole, J. D Nichols, R. Rudran, and M. S. Foster, eds.). Smithsonian Institution Press. Washington, U.S.A.
- López-Segurajáuregui, G., K. Gutiérrez Toledo, and R. A. Medellín. 2006. Cueva del Diablo: a Bat Cave in Tepoztlán. AMES Boletín 7:264–270.
- LÓPEZ-GONZÁLEZ, C., AND T. L. BEST. 2006. Current status of wintering sites of Mexican free-tailed bats *Tadarida brasiliensis mexicana* (Chiroptera: Molossidae) from Carlsbad cavern, New Mexico. Vertebrata Mexicana 18:13–22.
- LYNDON, R. F. 1992. Fruit and Seed Production: Aspects of Development, Environmental Physiology and Ecology. Cambridge University Press. New York, U.S.A.
- MARQUES, M., J. J. ROPER, AND A. P. B. SALVALAGGIO. 2004. Phenological patterns among plant life-forms in a subtropical forest in southern Brazil. Plant Ecology 173: 203–213.
- MEDELLÍN, R. A. 2003. Diversity and conservation of bats in Mexico: research priorities, strategies, and actions. Wildlife Society Bulletin 31:87–97.
- MEDELLÍN, R. A., H. T. ARITA, AND O. SANCHEZ. 2008. Identificación de los Murciélagos de México: Clave de Campo, 2nd ed. Universidad Nacional Autónoma de México, Ciudad de México, México.
- MEDELLÍN, R. A., ET AL. 2009. Conservación de especies migratorias y poblaciones transfronterizas. Pp. 459–515, *in* Capital

Natural de México. Vol. II. Estado de conservación y tendencias de cambio. Comisión Nacional para el Conocimiento y Uso de la Biodiversidad. Ciudad de México, México.

MEDELLÍN, R. A. 2016. *Leptonycteris nivalis*. In: IUCN 2017. The IUCN Red List of Threatened Species. Version 2018-2. <u>www.</u> <u>iucnredlist.org</u>. Accessed on January, 2022.

MEDELLÍN, R. A., ET AL. 2018. Follow me: Foraging distances of *Leptonycteris yerbabuenae* (Chiroptera: Phyllostomidae) in Sonora determined by fluorescent powder. Journal of Mammalogy 2:306-311.

MORENO-VALDEZ, A., W. E. GRANT, AND R. L. HONEYCUTT. 2000. A simulation model of Mexican long-nosed bat (*Leptonycteris niva-lis*) migration. Ecological Modelling 134:117–127.

MORENO-VALDEZ, A., R. L. HONEYCUTT, AND W. E. GRANT. 2004. Colony dynamics of *Leptonycteris nivalis* (Mexican long nosed bat) related to flowering *Agave* in northern Mexico. Journal of Mammalogy 85:453–459.

MORRONE, J. J. 2001. Biogeografía de América Latina y el Caribe. Universidad Nacional Autónoma de México, Ciudad de México, México.

MUÑOZ, M. E. S., ET AL. 2009. OpenModeller: A generic approach to species' potential distribution modelling. Geoinformatica 15:111–135.

Nix, H. A. 1986. A biogeographic analysis of Australian elapid snakes. Atlas of elapid snakes of Australia 7:4–15.

PETERSON, A. T., ET AL. 2011. Ecological Niches and Geographic Distributions. Princeton University Press. Princeton, U.S.A.

PHILLIPS, S. J., R. P. ANDERSON, AND R. E. SCHAPIRE. 2006. Maximum entropy modeling of species geographic distributions. Ecological Modelling 190:231–259.

PHILLIPS, S. J. AND M. DUDIK. 2008. Modeling of species distributions with Maxent: new extensions and a comprehensive evaluation. Ecography 31:161–175.

RICE, N. H., E. MARTÍNEZ-MEYER, AND A. T. PETERSON. 2003. Ecological niche differentiation in the *Aphelocoma* jays: a phylogenetic perspective. Biological Journal of the Linnean Society 80:369–383.

Rojas-Martínez, A., et al. 1999. Seasonal distribution of the long-nosed bat (*Leptonycteris curasoae*) in North America: does a generalized migration pattern really exist? Journal of Biogeography 26:1065–1077.

Rojas-Martínez, A. 2001. Determinación de movimientos altitudinales estacionales de tres especies de murciélagos nectarívoros (Phillostomidae: Glossophaginae) en el Valle de Tehuacán y la Cuenca del Balsas, México. PhD. Thesis. Universidad Nacional Autónoma de México, Ciudad de México.

RZEDOWSKI, J. 1978. Vegetación de México. 1st ed. Editorial Limusa, S. A., Ciudad de México, México.

SAENZ-ROMERO, C., ET AL. 2009. Spline models of contemporary, 2030, 2060 and 2090 climates for Mexico and their use in understanding climate-change impacts on the vegetation. Climate Change 102:595–623.

SANCHEZ, R., AND R. MEDELLÍN. 2007. Food habits of the threatened bat *Leptonycteris nivalis* (Chiroptera: Phyllostomidae) in a mating roost in Mexico. Journal of Natural History 41:25–28.

SAUSSURE, M. 1860. Note sur quelques mammiferes du Mexique. Revue Magasin de Zoologie 12:281–293.

SOBERÓN, J., AND A. T. PETERSON. 2004. Biodiversity Informatics: Managing and applying primary biodiversity data. Philosophical Transactions of the Royal Society of London 359:689–698.

STEVENSON, P. R., ET AL. 2008. Flowering patterns in a seasonal tropical lowland forest in western Amazonia. Biotropica 40:559–567.

STOCKWELL, D. R. B., AND I. R. NOBLE. 1992. Induction of sets of rules from animal distribution data: A robust and informative method of data analysis. Mathematics and Computers in Simulation 33:385–390.

SECERETARÍA DE MEDIO AMBIENTE Y RECURSOS NATURALES. 2010. Norma Oficial Mexicana NOM-059-SEMARNAT-2010. Protección ambiental-Especies nativas de México de flora y fauna silvestres-Categorías de riesgo y especificaciones para su inclusión, exclusión o cambio-Lista de especies en riesgo. Secretaría del Medio Ambiente y Recursos Naturales. México. February, 2021.

SCHMIDLY, D. J. 1991. The Bats of Texas. Texas A&M Press, Lubbock, U.S.A.

SIKES, R. S. 2016. Guidelines of the American Society of Mammalogists for the use of wild mammals in research and education. Journal of Mammalogy 97:663–688.

THE HUMANE SOCIETY OF THE UNITED STATES. 2013. Euthanasia Reference Manual. 2nd ed. Library of Congress. Washington, U.S.A

TÉLLEZ, Z. J. 2001. Migración de los murciélagos hocicudos (*Leptonycteris*) en el trópico mexicano. Bachelor thesis. Universidad Nacional Autónoma de México, Ciudad de México, México.

TÉLLEZ, O., ET AL. 2011. Desarrollo de coberturas digitales climáticas para México. Pp. 15–23, *in* Cambio Climático: Aproximaciones para el Estudio de su Efecto sobre la Biodiversidad (Sánchez Rojas, G., C. Ballesteros Barrera, and N. P. Pavón, eds.). Universidad Autónoma de Hidalgo, Pachuca, México.

TOLEDO, K. P. 2009. Hábitos reproductivos del murciélago magueyero mayor *Leptonycteris nivalis* (Chiroptera: Phyllostomidae) en la Cueva del Diablo, Tepoztlán, Morelos, México. Bachelor's thesis. Universidad Nacional Autónoma de México, Ciudad de México, México.

U. S. FISH AND WILDLIFE SERVICE (USFWS). 1994. Mexican Longnosed Bat (*Leptonycteris nivalis*) Recovery Plan. USFWS, Albuquerque, New Mexico, U.S.A.

U. S. FISH AND WILDLIFE SERVICE (USFWS). 2018. Species Status Assessment Report for the Mexican Long-nosed Bat (*Leptonycteris nivalis*), Version 1.1. U.S. Fish and Wildlife Service, New Mexico, U.S.A.

U. S. GEOLOGICAL SURVEY (USGS). 2001. HYDRO 1k. Elevation Derivative Database. <u>http://eros.usgs.gov/#/Find\_Data/Products\_and\_Data\_Available/gtopo30\_info</u>. Accessed on July 2013.

WILSON, D. E. 1985. Status Report: *Leptonycteris sanborni* Hoffmeister. Sanborn's Long-nosed Bat. U.S. Fish and Wildlife Service, Washington, U.S.A.

Associated editor: Jake Esselstyn and Giovani Hernández Canchola Submitted: August 27, 2022; Reviewed: October 5, 2022 Accepted: November 23, 2022; Published on line: January 27, 2023

## **Supplementary material**

www.revistas-conacyt.unam.mx/therya/index.php/THERYA/article/view/2231/2231\_Supplementary%20material